

NASCIO Demonstration Report

| Document information | |
|--|-----------------------------|
| Project Title | NASCIO |
| Project Number | 02.05 |
| Project Manager | Pildo Labs |
| Deliverable Name | NASCIO Demonstration Report |
| Edition | 01.01.00 |
| Template version | 01.00.00 |
| Task contributors | |
| Pildo Labs REGA Aeroports de Catalunya, Aeroclub Sabadell and Pildo Wessex LPR CatHelicopters UNIZA and LPS ONDA, RAM and IATC DHMI, Borajet and Blueskies BULATSA | |

Abstract

NASCIO: Navigation SESAR Concepts Involving Operators

The NASCIO project is focused on the demonstration of the new Navigation Specifications described in the new PBN Manual, throughout 8 scenarios with a total of 56 flight trials involving all the key players of the Advanced ATM value chain: ANSPs, CAAs, operators (corporative, regional, commercial) and types of aircraft (rotorcraft, fixed wing). This project aims at completing, in a coordinated manner, with other ongoing initiatives performed within various Research and Technological Frameworks towards the development of new advanced navigation concepts defined within SESAR.

Authoring & Approval

| Prepared By - Authors of the document. | | |
|--|------------------|------------|
| Name & Company | Position & Title | Date |
| Pildo Labs | | 31/12/2014 |

| Reviewed By - Reviewers internal to the project. | | |
|--|------------------|------------|
| Name & Company | Position & Title | Date |
| Pildo Labs | | 31/12/2014 |
| Pildo Labs | | 31/12/2014 |

| Approved for submission to the SJU By - Representatives of the company involved in the project. | | |
|---|--|------------|
| Name & Company Position & Title Date | | |
| Pildo Labs | | 31/12/2014 |

| Rejected By - Representatives of the company involved in the project. | | |
|---|---|------|
| Name & Company Position & Title Date | | Date |
| - | - | - |

| Rational for rejection | |
|------------------------|--|
| - | |

Document History

| Edition | Date | Status | Author | Justification |
|----------|------------|--------|--------|--------------------------------|
| 00.00.01 | 15/12/2014 | Draft | | New Document |
| 01.00.00 | 31/12/2014 | Issued | | First version delivered to SJU |
| 01.01.00 | 24/02/2015 | Issued | | Comments of SJU |

Intellectual Property Rights (foreground)

This deliverable consists of SJU foreground.

founding members

Table of Contents

| EXECUT | IVE SUMMARY | 4 |
|--|--|----------------------|
| 1 INTE | RODUCTION | 5 |
| 1.1 1.2 1.3 1.4 1.5 | PURPOSE OF THE DOCUMENT INTENDED READERSHIP STRUCTURE OF THE DOCUMENT GLOSSARY OF TERMS ACRONYMS AND TERMINOLOGY | 5 5 5 |
| 2 CON | ITEXT OF THE DEMONSTRATIONS | 9 |
| 2.1 | SCOPE OF THE DEMONSTRATION AND COMPLEMENTARITY WITH THE SESAR PROGRAMME | 10 |
| 3 PRC | OGRAMME MANAGEMENT | 15 |
| 3.1 3.2 3.3 3.4 3.5 | ORGANISATION WORK BREAKDOWN STRUCTURE FORMAL DELIVERABLES OTHER DELIVERABLES AND KEY PROJECT MILESTONES RISK MANAGEMENT | 17 18 18 |
| 4 EXE | CUTION OF DEMONSTRATION EXERCISES | 20 |
| 4.1 4.2 4.3 | EXERCISES PREPARATION EXERCISES EXECUTION DEVIATIONS FROM THE PLANNED ACTIVITIES | 20 |
| 5 EXE | RCISES RESULTS | 22 |
| 5.1 5.2 5.3 <i>5</i> .3. | SUMMARY OF EXERCISES RESULTS CHOICE OF METRICS AND INDICATORS ANALYSIS OF EXERCISES RESULTS, CONCLUSIONS AND RECOMMENDATIONS <i>Implementation status, challenges and blocking points</i> | 24 24 |
| 6 SUN | IMARY OF THE COMMUNICATION ACTIVITIES | 27 |
| 7 NEX | T STEPS | 28 |
| 7.1 7.2 7.3 | PROJECT OUTCOMES CONCLUSIONS RECOMMENDATIONS | 28 |
| 8 REF | ERENCES | 29 |
| 8.1 | REFERENCE DOCUMENTS | 29 |
| APPEND | | |
| A.1 A.2 A.3 A.4 A.5 A.6 | EXE-02.05-002 EXE-02.05-003 EXE-02.05-004 EXE-02.05-005 EXE-02.05-006 & EXE-02.05-007 EXE-02.05-008 | 32 33 34 35 |
| APPEND | | |
| APPEND | DIX C EGNOS Q4 2014 BULLETIN | 38 |
| APPEND | PPENDIX D MAGHREB ARAB PRESS40 | |

founding members



List of tables

| Table 2-1: Demonstration Exercise for EXE-02.05-001 | . 10 |
|--|------|
| Table 2-2: Demonstration Exercise for EXE-02.05-002 | |
| Table 2-3: Demonstration Exercise for EXE-02.05-003 | .11 |
| Table 2-4: Demonstration Exercise for EXE-02.05-004 | |
| Table 2-5: Demonstration Exercise for EXE-02.05-005 | .12 |
| Table 2-6: Demonstration Exercise for EXE-02.05-006 | |
| Table 2-7: Demonstration Exercise for EXE-02.05-007 | .13 |
| Table 2-8: Demonstration Exercise for EXE-02.05-008 | |
| Table 3-1: NASCIO POCs | .15 |
| Table 3-2: Formal Deliverables | |
| Table 3-3: Other deliverables and key milestones | . 18 |
| Table 3-4 Identified risks | 19 |
| Table 4-1 Exercises preparation summary | 20 |
| Table 4-2 Exercise execution dates and number of flights | 21 |
| Table 4-3 Deviations from planned activities | 21 |
| | |

List of figures

| Figure 3-1: Project organisation chart | 16 | 3 |
|---|----|---|
| Figure 3-2: NASCIO Work Breakdown Structure | 17 | 7 |

founding members



Executive summary

This document is the deliverable **B1: Demonstration Report** of the project NASCIO (02.05). It contains information on the execution of the exercises planned on document **A1: Demonstration Plan.** The information provided includes:

- Overview of the management organization
- Exercise preparation information
- Exercise execution detail, including deviations from the demonstration plan
- Summary of communication activities
- Conclusions and recommendations

The European States are in different phases of implementation of A37-11 Performance-based navigation global goals as defined in the ICAO 37th Assembly resolutions, and particularly "Implementation of RNAV and RNP operations (where required) for en route and terminal areas according to established timelines and intermediate milestones". SESAR SJU has identified a need to support the implementation of advanced navigation concepts in ECAC area within the framework of demonstration activities. The focus of the NASCIO project demonstration activities is on emphasizing GNSS based RNAV and RNP benefits to the aircraft and airport operators, while supporting ANSP and regulators in achievement of the national PBN implementation plans.

In support of these demonstration activities, advanced Instrument Flight Procedures (GNSS RNAV Point in Space SID, GNSS based RNP AR APCH and SID, Simultaneous Non-Interfering APV SBAS in mixed rotary/fixed wing operational environment, and Low Level GNSS RNAV-1 helicopter routes) have been designed and validated using the advancement of the NASCIO demonstration activities. NASCIO demonstration activities also promote state-of-the-art EGNOS, supporting navigation performance requirements for RNP AR APCHs and RNAV SIDs/STARs, for both helicopter and airplane operators.

The project is formed by the following companies:

- PILDO Labs: leader of the project, responsible of the project management and the analysis of the data recorded during the exercise.
- **Operators:** REGA, Aeroclub Sabadell, LPR, CAT Helicopters, UNIZA, IATC, RAM, Blueskies
- ANSPs: BULATSA, ONDA, DHMI

The project has been successfully executed following the plan established.

Some difficulties were encountered due to the unavailability of some aircraft, but the provided mitigation actions allowed the execution of the exercises.

Main conclusions of the exercise are that:

- Novel navigation operational concepts developed within SESAR, relying on GNSS technology and services, contributes to improve the fly ability of less served infrastructure, by providing best value for money solution to actual operators, in particular within general, business and regional aviation.
- Rotorcraft community gets important safety and operational benefits throughout the introduction of Point-In-Space flight procedures and Low Level Routes, facilitating emergency operations today only possible under visual conditions and rules.
- Questionnaires to Pilots and ATCOs show an overall acceptance of the concepts implementation.

4 of 42

1 Introduction

1.1 Purpose of the document

This document is the **deliverable B1: Demonstration Report**.

This document provides the Demonstration Report for NASCIO project and describes the results of demonstration exercises defined in deliverable A1: Demonstration Plan [1] and how they have been conducted.

1.2 Intended readership

The SESAR Joint Undertaking (SJU) and, particularly the SJU's points of contact and SESAR WP5 leaders and reviewers assigned for NASCIO shall found this document particularly interesting as it provides an accurate description of the demonstration exercises execution.

Secondly, this document could be used by all members of the project as it contains clear descriptions of all technical and operational concepts, details and tools used during the project.

Finally, the document might provide remarkable inputs to other projects dealing with PBN navigation applications implementation.

1.3 Structure of the document

The document is organised as follows:

- Section 1 is this introduction;
- Section 2 presents how this project and the demonstrations are related with the SESAR programme and the near-future objectives of different stakeholders;
- Section 3 explains the programme management;
- Section 4 provides general information regarding the execution of the exercises;
- Section 5 contains an overview of the most relevant results regarding the execution of all exercises;
- Section 6 includes all the demonstration exercises reports, mostly referencing each exercise end report;
- Section 7 is the summary of project's communication activities carried out in the frame of the project;
- Section 8 provides the conclusions and recommendations based on the obtained results;
- Section 9 includes the applicable and reference documents;
- Annexes, where additional details referenced along the document are provided.

1.4 Glossary of terms

Approach Procedure with Vertical guidance (APV): An instrument procedure which utilizes lateral and vertical guidance but does not meet the requirements established for precision approach and landing operations.

Required Navigation Performance (RNP): Navigation performance necessary to execute an operation within a defined airspace.



5 of 42

Note. - Navigation performance and requirements are defined for a particular RNP type and/or application.

Required Navigation Performance – Authorisation Required (RNP-AR): RNP AR APCH operations are classified as approach procedures with vertical guidance (APVs) in accordance with Annex 6 — Operation of Aircraft. This type of operation requires a positive vertical navigation (VNAV) guidance system for the final approach segment (FAS). Current RNP AR APCH implementations utilize a barometric vertical navigation system (BARO-VNAV) meeting specified airworthiness requirements. Other suitably accurate vertical guidance may be implemented provided equivalent accuracy, integrity and containment can be assured.

1.5 Acronyms and Terminology

| Term | Definition |
|--------|---|
| A/C | Aircraft |
| AD | Aerodrome |
| AIP | Aeronautical Information Publication |
| AMSL | Above Mean Sea Level |
| АРСН | Approach |
| APV | Approach with Vertical Guidance |
| ARP | Aerodrome Reference Point |
| АТМ | Air Traffic Management |
| ATS | Air Traffic Services |
| САА | Civil Aviation Authority |
| DEP | Departure |
| EFIS | Electronic Flight Instrument System |
| EGNOS | European Geostationary Navigation Overlay Service |
| EPBC | OACI code Babice aerodrome |
| EPLL | OACI code Lodz airport |
| FAF | Final Approach Fix |
| FAP | Final Approach Point |
| FAS | Final Approach Segment |
| FAS-DB | Final Approach Segment – Data Block |
| FTE | Flight Technical Error |

founding members



Avenue de Cortenbergh 100 | B- 1000 Bruxelles | www.sesarju.eu

6 of 42

| Term | Definition |
|---------|--|
| GMTN | OACI code Tetouan Saniat R'mel airport |
| GNSS | Global Navigation Satellite System |
| GPS | Global Positioning System |
| GPS-NPA | Global Positioning System – Non Precision Approach |
| IAF | Initial Approach Fix |
| IF | Intermediate fix / Initial fix |
| IFP | Instrumental Flight Procedure |
| IFR | Instrumental Flight Rules |
| LBBG | OACI code Burgas airport |
| LEBL | OACI code Barcelona - El Prat airport |
| LELL | OACI code Sabadell airport |
| LESU | OACI code La Seu d'Urgell aerodrome |
| LNAV | Lateral Navigation |
| LPV | Localizer Performance with Vertical guidance |
| LSA | Local Safety Authorities |
| LSIK | OACI code Interlaken Hospital heliport |
| LSXI | OACI code Wilderswil airport (REGA base) |
| LTFD | OACI code Balikesir Koca Seyit airport |
| LZIB | OACI code Bratislava airport |
| MAPt | Missed Approach Point |
| MFD | Multi-function Display |
| MNM | Minimum |
| OFA | Operational Focus Area |
| PBN | Performance Based Navigation |
| PFD | Primary Flight Display |
| PinS | Point in Space |
| RNAV | Area Navigation |

founding members



Avenue de Cortenbergh 100 | B- 1000 Bruxelles | www.sesarju.eu

7 of 42

| Term | Definition |
|--------|--|
| RNP | Required Navigation Performance |
| RNP-AR | Required Navigation Performance – Authorisation Required |
| RWY | Runway |
| SESAR | Single European Sky ATM Research Programme |
| SID | Standard Instrumental Departure |
| SJU | SESAR Joint Undertaking |
| THR | Threshold |
| ТМА | Terminal Control Area |
| TWR | Tower |
| VFR | Visual Flight Rules |
| VMC | Visual Meteorological Conditions |
| VNAV | Vertical Navigation |
| WP | Waypoint |

founding members



2 Context of the Demonstrations

Following ICAO recommendations, the regional ANSPs are target stakeholder for the implementation of Performance Based Concepts. Most of European ANSPs still do not have defined PBN implementation roadmap or PBN Implementation plans fully developed. There are a spectrum of reasons for this status, the knowledge capacity required by the ANSP's and the CAA staff being one of them. Better use of airspace, including its design, shaped upon PBN concepts and enormously increased situational awareness for both flight crew and ATCO, are considered as the key immediate benefits.

Demand for introducing new navigation applications in all flight phases is there, since most of airline operators are looking for the capabilities and services oriented to both increase efficiency and to reduce the fuel burn in their operations. At this moment it seems that the actual requests by users on APV approaches operations are mainly focused on those operations enabled through Barometric guidance, so called APV BARO-VNAV, but things are moving fast and first formal demands of PBN concepts are being received by ANSP's.

NASCIO shall support ANSPs on one side to provide better understanding and training on the elements to be put in place for those operations since the applied methodology at project level is based on generic PBN material.

In this sense, it is worth to mention that for the CAA's, the NASCIO Demonstration Activities represents the possibility of understanding the particularities linked to the implementation of new PBN concepts in order to adapt existing internal processes to the validation / certification of advanced ATM solutions and accelerate the future acceptance by involving them since the very beginning and making them participate in the complete implementation life-cycle.

The participation of aircraft operators in the NASCIO Demonstration Activities is based on the need of understanding the benefits of extended PBN and RNP solutions, and especially those related with efficiency increase in terms of all-weather conditions operations and fuel burn reduction.

The main interest of the operators is to take advantage of the new RNAV GNSS procedures in order to:

- Optimize approach routing from various arrival directions;
- Optimize the descent profile provided the APV SBAS;
- Allow engine-idle descent (at least during the final segment);
- Improve track keeping;
- Use of more flexible route and procedure design.

All of these lead to reduced fuel burn and noise footprint, which finally means a reduced environmental impact and reduced costs.

On top of that, the reduction of delays, diversions and cancellations due to bad weather is a very high priority for commercial flights.

NASCIO Demonstration Activities represent a completion of the work in various on-going R&D initiatives aimed at implementation or development of the advanced navigation concepts defined within SESAR, in a coordinated way allowing consolidation of eight PBN related activities.

In particular, benefits of implementing the RNAV/RNP navigation applications is under scope of all demonstration activities, covering all instrument flight phases, from the RNAV departures though enroute RNAV applications to RNP approaches.

Demonstration activities are also aiming at attracting the national Civil Aviation Authorities' more attention in order to assure better acceptance of on-going RNP concepts implementation, among NASCIO target stakeholders, the aircraft and airport operators, in the state whom the particular demonstration scenario is applicable.

NASCIO Demonstration Activities have unified objectives:

- To demonstrate in a multi-aircraft/flight environment the benefits provided by new navigation operational concepts being developed within SESAR;
- To capitalize and complement results from other R&D activities in order to evaluate them in a pre-operational environment;
- To provide interested Stakeholders and Operators the possibility to evaluate advanced concepts and solutions in a pre-operational environment, involving their own fleet and means;
- To accelerate operational acceptance and subsequent industrialization of PBN and RNP concepts, including EGNOS APV procedures, capitalizing available pre-operational material;
- To feed the results outcome from the demonstrations within the SESAR activities as in proofof-concept consolidation;
- To increase operational exposure of advanced navigation concepts to a wider audience and in particular operators;
- To coordinate and optimize efforts between all players, activities and Institutions involved on the development of new navigation concepts.

| Demonstration Exercise ID and Title | EXE-02.05-001 Helicopter PinS RNP 0.3 APCHs/DEPs in Switzerland |
|--|--|
| Leading organization | Pildo Labs |
| Demonstration exercise objectives | To demonstrate EGNOS capabilities for use in PinS RNP 0.3 APCH and SID Operations |
| OFA addressed | OFA02.02.04 Approach Procedures with Vertical Guidance |
| Applicable Operational Context | LSIK Interlaken hospital heliport |
| Number of flight trials | 10 |
| Demonstration Technique | Flight trials on GNSS equipped helicopter with additional flight validation platform installed inside. |

2.1 Scope of the demonstration and complementarity with the SESAR Programme

Table 2-1: Demonstration Exercise for EXE-02.05-001

founding members

| Demonstration Exercise ID and Title | EXE-02.05-002 Regional airline GNSS RNAV-1 SIDs, RNP AR APCHs and RNP APCHs in Spain |
|--|--|
| Leading organization | Pildo Labs |
| Demonstration exercise objectives | To demonstrate EGNOS capabilities for use in RNAV-1 Operations in TMA and |
| | To demonstrate EGNOS capabilities for use in APV SBAS Operations |
| OFA addressed | OFA: 02.02.04 Approach Procedures with Vertical Guidance; OFA: 02.01.01 Optimised RNP Structures |
| Applicable Operational Context | LESU La Seu d'Urgell airport |
| | LELL Sabadell airport |
| Number of flight trials | 6 |
| Demonstration Technique | Flight trials on GNSS equipped aircraft with additional flight validation platform installed inside. |

Table 2-2: Demonstration Exercise for EXE-02.05-002

| Demonstration Exercise ID and Title | EXE-02.05-003 Helicopter GNSS PinS DEP, RNP APCH and RNAV Route in Poland |
|--|--|
| Leading organization | Pildo Labs |
| Demonstration exercise objectives | To demonstrate EGNOS capabilities for use in SBAS APVs and PinS DEP Operations |
| | To demonstrate benefits of the GNSS based LOW RNAV-1 helicopter routes |
| | To support PANSA for the implementation of the GNSS based RNP/RNAV operations |
| OFA addressed | OFA: 02.02.04 Approach Procedures with Vertical Guidance; OFA: 02.01.01 Optimised RNP Structures |
| Applicable Operational Context | EPLL Lodz Lublinek airport |
| | EPBC Babice airport |
| Number of flight trials | 6 |
| Demonstration Technique | Flight trials on GNSS equipped helicopter with additional flight validation platform installed inside. |

Table 2-3: Demonstration Exercise for EXE-02.05-003

founding members



Avenue de Cortenbergh 100 | B- 1000 Bruxelles | www.sesarju.eu

11 of 42

| Demonstration Exercise ID and Title | EXE-02.05-004 Helicopter SNI RNP 0.3 PinS APCHs and RNAV route in Spain |
|--|--|
| Leading organization | Pildo Labs |
| Demonstration exercise objectives | To demonstrate SNI operations at the airports To demonstrate benefits of the GNSS based LOW LVL RNAV-1 helicopter routes To demonstrate EGNOS capabilities for use in APV SBAS PinS Operations |
| OFA addressed | OFA: 02.02.04 Approach Procedures with Vertical Guidance; OFA: 02.01.01 Optimised RNP Structures |
| Applicable Operational Context | LEBL Barcelona airport LESU La Seu d'Urgell airport |
| Number of flight trials | 6 |
| Demonstration Technique | Flight trials on GNSS equipped helicopter with additional flight validation platform installed inside. |

 Table 2-4: Demonstration Exercise for EXE-02.05-004

| Demonstration Exercise ID and Title | EXE-02.05-005 General Aviation APVs in Slovakia |
|--|--|
| Leading organization | Pildo Labs |
| Demonstration exercise objectives | To support LPS SR for the implementation of the APV SBAS Operations |
| | To demonstrate EGNOS capabilities for use in APV SBAS Operations |
| OFA addressed | 02.02.04 Approach Procedures with Vertical Guidance |
| Applicable Operational Context | LZIB Bratislava airport |
| Number of flight trials | 6 |
| Demonstration Technique | Flight trials on GNSS equipped airplane with additional flight validation platform installed inside. |

Table 2-5: Demonstration Exercise for EXE-02.05-005

founding members

Avenue de Cortenbergh 100 | B- 1000 Bruxelles | www.sesarju.eu

12 of 42

| Demonstration Exercise ID and Title | EXE-02.05-006 Regional airline APVs in Morocco |
|--|---|
| Leading organization | Pildo Labs |
| Demonstration exercise objectives | To demonstrate benefits of the APV SBAS operations To support ONDA for the implementation of the APV SBAS Operations |
| OFA addressed | OFA: 02.02.04 Approach Procedures with Vertical Guidance |
| Applicable Operational Context | GMTN Tetouan Saniat R'mel airport |
| Number of flight trials | 6 |
| Demonstration Technique | Flight trials on GNSS equipped airplane with additional flight validation platform installed inside. |

Table 2-6: Demonstration Exercise for EXE-02.05-006

| Demonstration Exercise ID and Title | EXE-02.05-007 Regional airline APVs in Turkey |
|--------------------------------------|---|
| Leading organization | Pildo Labs |
| Demonstration exercise objectives | To demonstrate benefits of the APV SBAS operations To support DHMI for the implementation of the APV SBAS Operations |
| OFA addressed | OFA: 02.02.04 Approach Procedures with Vertical Guidance |
| Applicable Operational Context | LTFD Balikesir Koca Seyit airport |
| Number of flight trials | 8 |
| Demonstration Technique | Flight trials on GNSS equipped aircraft with additional flight validation platform installed inside. |

Table 2-7: Demonstration Exercise for EXE-02.05-007

founding members

Avenue de Cortenbergh 100 | B- 1000 Bruxelles | www.sesarju.eu

13 of 42

| Demonstration Exercise ID and Title | EXE-02.05-008 Corporate aviation APVs in Bulgaria |
|--|--|
| Leading organization | Pildo Labs |
| Demonstration exercise objectives | To demonstrate benefits of the APV SBAS operations To support LSA for the implementation of the APV SBAS Operations |
| OFA addressed | OFA: 02.02.04 Approach Procedures with Vertical Guidance |
| Applicable Operational Context | LBBG Burgas airport |
| Number of flight trials | 8 |
| Demonstration Technique | Flight trials on GNSS equipped airplane with additional flight validation platform installed inside. |

Table 2-8: Demonstration Exercise for EXE-02.05-008

founding members

14 of 42

3 Programme management

3.1 Organisation

The NASCIO project consortium is composed by several partners and supporters. Pildo Labs has been acting as project "Coordinator", conducting project management with all "Consortium Members". Under such organisation, Pildo has been responsible for most project management tasks, and in particular of those related with interfacing with the SJU. This includes, between others, submission of deliverables, quarterly progress reporting, and notification of significant project achievements and organisation of project meetings.

The following table provides information on Point of Contacts for each of NASCIO project consortium member:

| Consortium member | Managerial POC | Technical POC |
|-------------------------------|----------------|---------------|
| Pildo Labs (PLD) | | |
| REGA | | |
| Aeroports de Catalunya (ACAT) | | |
| LPR | | |
| CAT Helicopters (CATH) | | |
| Zilina University (UNIZA) | | |
| ONDA | | |
| DHMI | | |
| Bulatsa (BUL) | | - |
| Supporter | Managerial POC | Technical POC |
| Aeroclub Sabadell (AERO) | | |
| Pildo Wessex (WES) | | |
| LPS SR | | - |
| RAM | | - |
| IATC | | - |
| Borajet (BOR) | | - |
| Blue Skies Aviation (BLUE) | | - |

Table 3-1: NASCIO POCs

The following figure provides an overview of the project organisation:



Avenue de Cortenbergh 100 | B- 1000 Bruxelles | www.sesarju.eu

15 of 42

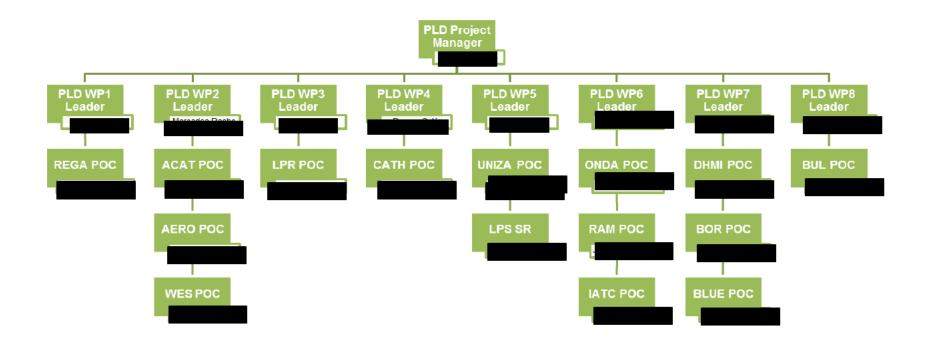


Figure 3-1: Project organisation chart

founding members

Avenue de Cortenbergh 100 | B- 1000 Bruxelles | www.sesarju.eu

16 of 42

3.2 Work Breakdown Structure

In the following Figure the NASCIO Work Breakdown Structure is shown together with responsibility assignment within sub-working packages.

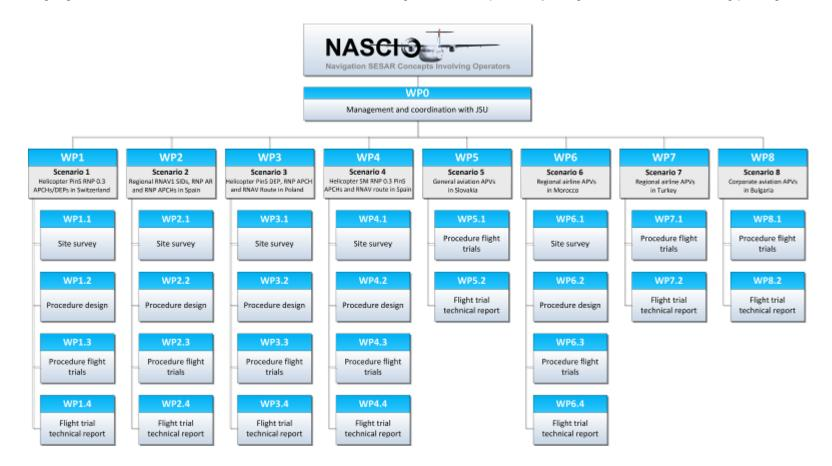


Figure 3-2: NASCIO Work Breakdown Structure

founding members

Avenue de Cortenbergh 100 | B- 1000 Bruxelles | www.sesarju.eu

3.3 Formal Deliverables

The following deliverables have been sent in the dates mentioned below:

| Deliverable name | Date |
|---------------------------|------------|
| Demonstration Plan (A1) | 21/12/2012 |
| Demonstration Report (B1) | 31/12/2014 |

 Table 3-2: Formal Deliverables

3.4 Other deliverables and key project milestones

The following table depicts the details for the achievement of milestones and the submission of other project deliverables.

| Deliverable/Milestone name | Date |
|-------------------------------------|---|
| KOM Minutes of Meeting | 14/09/2012 |
| Acceptance Review #1 | 28/10/2012 + <60 days (After acceptance of Deliverable A.1) |
| Mid project Critical Review Meeting | 17/10/2013 |
| EXE-02.05-001 End report | 31/12/2014 |
| EXE-02.05-002 End report | 31/12/2014 |
| EXE-02.05-003 End report | 31/12/2014 |
| EXE-02.05-004 End report | 31/12/2014 |
| EXE-02.05-005 End report | 31/12/2014 |
| EXE-02.05-006 End report | 31/12/2014 |
| EXE-02.05-007 End report | 31/12/2014 |
| EXE-02.05-008 End report | 31/12/2014 |
| Final Review #2 | 31/12/2014 + <60 days (After acceptance of Deliverable B.1) |

Table 3-3: Other deliverables and key milestones

founding members



3.5 Risk Management

A risk is any foreseeable circumstance that might affect the project in a negative way.

A responsible entity is assigned to each risk to assure that the necessary mitigation actions are undertaken.

Pildo Labs shall do a continuous monitoring of the risks identified below, as well as of those arising during the project (which would be included as part of the quarterly reports).

| Risk description | Probability | Severity | Owner | Developed |
|--|-------------|----------|--------------------|-----------|
| Lack of human resources, personnel becomes not available during the project | Low | Low | All | NO |
| Supporter of the demonstration exercise is unable to participate in activity • EXE-02.05-002 • EXE-02.05-006 • EXE-02.05-007 | Medium | High | Pildo | YES (*) |
| GNSS equipped airplane is not available at the moment of IFP flight validation EXE-02.05-002 EXE-02.05-006 | Medium | High | Pildo | NO |
| GNSS equipped helicopter is not available at the moment of IFP flight validationEXE-02.05-004 | Medium | High | CAT Helicopters | NO |
| Initial assumptions for the IFP Design proved misleading during development process and limiting potential operationalization (certification process by respective CAA) EXE-02.05-003 | Medium | Low | LPR | NO |
| Flight Validation of the RNP AR IAP is limited by technological capabilities of the Flight Validation and Inspection system EXE-02.05-001 | Medium | High | Pildo | NO |

Table 3-4 Identified risks

(*) This risk was mitigated by subcontracting other supporters (AERO, BLUE and IATC), which provided GNSS equipped aircraft for the demonstration flights.



4 Execution of Demonstration Exercises

4.1 Exercises Preparation

This section summarises the activities undertaken to prepare the demonstration exercise. The following table depicts the tasks carried out per scenario:

| Scenario | Procedure Design | Ground Validation | ATS Coordination | Tools and A/C |
|---------------|---------------------|----------------------|---------------------|---|
| EXE-02.05-001 | Y | Y | Y | ProDAN, Platero, AW109-SP |
| EXE-02.05-002 | Y | Y | Y | ProDAN, Platero, Cessna 182T |
| EXE-02.05-003 | Υ | Y | Y | ProDAN, Platero, LPR flight simulator, EC-135 |
| EXE-02.05-004 | Y | Y | Y | ProDAN, Platero, AS355 |
| EXE-02.05-005 | Ν | Y | Y | Platero, Piper Seneca III |
| EXE-02.05-006 | Y | Y | Y | ProDAN, Platero, Tecnam P2006T |
| EXE-02.05-007 | Ν | Y | Y | Platero, Cessna 402B |
| EXE-02.05-008 | Ν | Y | Y | Platero, F2TH |

Detailed information about the preparatory activities can be found in the different exercises execution end reports [2].

4.2 Exercises Execution

The activities included in the exercise execution are the pre-flight briefing, the demonstration flight and data collection, and finally, flight data processing and post-flight briefing.

The number of flights and the date when the exercises where executed are summarized in the table below:

| Exercise ID | Number of flights | Exercise Execution End Date |
|---------------|-------------------|-----------------------------|
| EXE-02.05-001 | N/A (*) | Planned Q1 2015 |
| EXE-02.05-002 | 10 | 10/09/2014 |
| EXE-02.05-003 | 13 | 11/04/2014 |
| EXE-02.05-004 | 12 | 29/08/2014 |
| EXE-02.05-005 | 10 | 02/10/2014 |



| Exercise ID | Number of flights | Exercise Execution End Date |
|---------------|-------------------|-----------------------------|
| EXE-02.05-006 | 3 | 18/12/2014 |
| EXE-02.05-007 | 4 | 02/12/2014 |
| EXE-02.05-008 | 15 | 21/11/2014 |

Table 4-2 Exercise execution dates and number of flights

(*) EXE-02.05-001 demonstration flights cannot be performed due to unavailability of AW109-SP helicopter from REGA (maintenance issues for more than 50% of the total fleet). More information described in EXE-02.05-001 End Report [2].

4.3 Deviations from the planned activities

This section summarizes the changes with respect to the content within the Demonstration Plan. The following table lists a brief description of the deviations found in each scenario.

| Exercise ID | Deviations description |
|---------------|--|
| EXE-02.05-001 | Unavailability of AW109-SP due to maintenance issues. |
| EXE-02.05-002 | Unavailability of ATR 42-600 from Pyrenees Airlines and ATR; Procedure designed at LELL airport to test the flight validation platform. |
| EXE-02.05-003 | N/A |
| EXE-02.05-004 | No landings in LEBL because the heliport is still under certification process; Problems with GNSS signal and flights data processing; Lack of time/dates to perform the route LESU – LEBL. |
| EXE-02.05-005 | Zilina University replaced CAA SK as a consortium member; Due to this consortium change, the initial scope of the scenario (RNAV-1 SIDs/STARs) was modified to perform APV procedures at LZIB airport, designed by LPS SR in the frame of ACCEPTA project |
| EXE-02.05-006 | Unavailability of ATR aircraft from RAM. |
| EXE-02.05-007 | Unavailability of ATR aircraft from BORAJET; Alternative procedure designed by Pildo flown due to bad weather conditions. |
| EXE-02.05-008 | Platero display not installed in the cockpit; Procedure waypoints manually entered in aircraft's FMS → deviations in FAS. |

Table 4-3 Deviations from planned activities

The full description of the deviations from the planned activities can be found in the exercises execution end reports [2].



5 Exercises Results

5.1 Summary of Exercises Results

This section lists the objectives set in the demonstration plan [1] together with information of the status reached and a justification.

| Exercise ID | EXE-02.05-003, EXE-02.05-004 |
|-----------------------------|---|
| Demo Objective | Demonstrate safety and navigation performance capabilities of EGNOS based RNAV Navigation Application in the RNAV-1 or RNP x en-route low level helicopter operations. |
| Objective ID | OBJ-02.05-1 |
| Success Criterion | Lower operational MEA than for conventional IFR procedures demonstrated during both procedure design and flight validation phases. Increased safety level of operations through improved situational awareness. Positive acceptance by the aircraft operators and ANSP. LSSIP updated by the CAA with addressing demonstration activities. |
| Demo Objective Status | ОК |
| Justification | EXE-02.05-003 and EXE-02.05-004 End Reports [2] demonstrate a positive result regarding this objective according to the KPIs defined in section 5.2. |

| Exercise ID | EXE-02.05-002, EXE-02.05-008 |
|-----------------------------|--|
| Demo Objective | Demonstrate safety and navigation performance capabilities of EGNOS based RNAV Navigation Application in the RNAV-1 and RNP x SID/STAR airline and helicopter operations. |
| Objective ID | OBJ-02.05-2 |
| Success Criterion | Lower operational MSA and APCH minima than for conventional IFR procedures demonstrated during both procedure design and flight validation phases. Increased safety level of operations through improved situational awareness. LSSIP updated by the CAA with addressing demonstration activities. |
| Demo Objective Status | ок |
| Justification | The results in the EXE-02.05-002 and EXE-02.05-008 End Reports [2] show a successful objective achievement according to the results based on the pilot's opinion and deviations from nominal trajectory. |

founding members



| Exercise ID | EXE-02.05-002 |
|-----------------------------|--|
| Demo Objective | Demonstrate safety and navigation performance capabilities of EGNOS based RNP AR Navigation Application in curved approach helicopter operations. |
| Objective ID | OBJ-02.05-3 |
| Success Criterion | Same flyability and lower minima of the RNP AR Approach based on EGNOS than with other RNP APCH or conventional IAP demonstrated during both procedure design and flight validation phases. Improved use of airspace structure and limitations of the conventional navigation applications demonstrated during both procedure design phase. Increased safety level of operations through improved situational awareness. LSSIP updated by the CAA with addressing demonstration activities. |
| Demo Objective Status | ОК |
| Justification | The results in the EXE-02.05-002 End Report [2] showing the designed procedure and the performance of the pilot executing this type of approaches prove a successful objective achievement. |

| Exercise ID | EXE-02.05-001, EXE-02.05-002, EXE-02.05-003, EXE-02.05-004, EXE-02.05-005, EXE-02.05-006, EXE-02.05-007, EXE-02.05-008 |
|-----------------------------|---|
| Demo Objective | To get to a pre-operational stage in the implementation of the APV SBAS Approach operations. |
| Objective ID | OBJ-02.05-4 |
| Success Criterion | Lower minima and better flyability of the APV SBAS than for the conventional IAP demonstrated during both procedure design and flight validation phases. Increased safety level of operations through improved situational awareness. Positive acceptance by the aircraft operators and ANSP. LSSIP updated by the CAA with addressing demonstration activities. |
| Demo Objective Status | ОК |
| Justification | The results of the different exercise end reports [2] prove a better flyability and lower minima of APV SBAS procedures, an increased level of safety and a positive acceptance by operators and ANSP according to the KPIs defined in section 5.2. |

founding members



23 of 42

5.2 Choice of metrics and indicators

The following KPIs are defined to measure the results of the exercises and are calculated accumulating the data collected for all flights as well as the pilots opinion:

- Degree of satisfaction of pilots;
- Flyability of introduced procedures, including subjective evaluation from pilots and average deviations during the flight (meters).

The flight data has been collected from Platero, a flight validation platform provided by Pildo Labs and installed in the aircraft of each scenario. The collected data has been processed to obtain the deviation values.

5.3 Analysis of Exercises Results, Conclusions and Recommendations

Please refer to exercises end reports [2] for a detailed explanation of the results of the flight demonstrations, and to the section 7 of this document for general conclusions and recommendations of the exercises included in the project.

5.3.1 Implementation status, challenges and blocking points

| Exercise ID | EXE-02.05-001 |
|-----------------------|---|
| | Helicopter PinS RNP 0.3 APCHs/DEPs in Switzerland |
| Implementation status | N/A, flights to be scheduled on the first quarter of 2015. |
| Proposed actions | Code procedures into avionics database of AW109-SP FMS and arrange possible dates to perform the flight demonstrations. |

| Exercise ID | EXE-02.05-002 |
|-----------------------|--|
| | Regional airline GNSS RNAV-1 SIDs, RNP AR APCHs and RNP APCHs in Spain |
| Implementation status | The operational implementation process of the procedures is blocked by the Spanish CAA (AESA). |
| | Current Spanish regulations do not allow the implementation of instrument flight procedures to non-IFR runway, which is the case of La Seu d'Urgell airport. |
| Proposed actions | Pressure to Spanish Ministry of Infrastructures ("Fomento") at highest possible level from EU institutions (EASA, SESAR, European Commission) for forcing a change on the regulations. |

| Exercise ID | EXE-02.05-003 Helicopter GNSS PinS DEP, RNP APCH and RNAV Route in Poland |
|--------------------------|---|
| Implementation status | The operational implementation process of the procedures was started the body in charge of national AIP for publication and approval in coordination with CAA. No planning or schedule has been provided with regard to publication or approval. |

founding members



Avenue de Cortenbergh 100 | B- 1000 Bruxelles | www.sesarju.eu

| Encountered difficulties | Doubts from the aerodrome management related to the operational costs (procedure maintenance, periodic reviews, changes) of the procedures Doubs from the aerodrome related to responsibility in case of aviation accident or incident Possible need for signing a letter of agreement between the aerodrome and the operators flying the procedure Possible costs for training AFIS officers because of the implementation of the new procedure. |
|-----------------------------|--|
| Proposed actions | Encourage Air Navigation Service Providers (PANSA in Poland) to handle the publication and maintenance of IFR procedures for small aerodromes. |

| Exercise ID | EXE-02.05-004 |
|--------------------------|--|
| | Helicopter SNI RNP 0.3 PinS APCHs and RNAV route in Spain |
| Implementation status | The low-level connecting route between La Seu and Barcelona cannot be implemented as it is designed in class G airspace (uncontrolled). |
| | Current Spanish regulations do not allow the implementation of instrument flight procedures in uncontrolled airspace. This policy is contractor with new SERA regulation. |
| | Implementation of SNI procedure for BCN airport is pending for final implementation and certification of new helipad. |
| Proposed actions | Pressure to Spanish Ministry of Infrastructures ("Fomento") at highest possible level from EU institutions (EASA, SESAR, European Commission) for forcing a change on the regulations. |

| Exercise ID | EXE-02.05-005 |
|-----------------------|--|
| | General Aviation APVs in Slovakia |
| Implementation status | Procedures published in the Slovakian AIP (05-FEB-2015). |

| Exercise ID | EXE-02.05-006 Regional airline APVs in Morocco |
|--------------------------|---|
| Implementation status | Flights were intended to demonstrate the advantage of EGNOS in the region to the main aviation stakeholders: ONDA, RAM, airport, local operators. Procedure publication is subject to an establishment of an EGNOS working agreement between ONDA and the ESSP, or alternatively consider other procedures for non-EU countries that would not require any agreement signature as per today accepted for basic GPS |

founding members



| Exercise ID | EXE-02.05-007 |
|--------------------------|--|
| | Regional airline APVs in Turkey |
| | Flights were intended to demonstrate the advantage of EGNOS in the region to the main aviation stakeholders: DHMI, Borajet, airport, local operators. |
| Implementation status | Procedure publication is subject to an establishment of an EGNOS working agreement between DHMI and the ESSP, or alternatively consider other procedures for non-EU countries that would not require any agreement signature as per today accepted for basic GPS |

| Exercise ID | EXE-02.05-008 |
|--------------------------|---|
| | Corporate aviation APVs in Bulgaria |
| Implementation status | Procedures are expected to be published in the Bulgarian AIP by mid 2015. |
| Encountered difficulties | Aircraft not ready for validating of EGNOS based procedures |



.

6 Summary of the Communication Activities

This section presents the list of communication activities performed in the frame of the project:

NASCIO Press Releases

Distributed along a large list of contacts detailed in the demonstration plan [1], a copy of the NASCIO press releases is included in Appendix A.

SESAR JU News section Article

Article prepared by SESAR JU, based on the Project's Press Release related to this scenario. The article describes and presents the NASCIO project and the SNI concept, which has been tested in the EXE-02.05-004.

The link to the website article is: <u>http://www.sesarju.eu/newsroom/all-news/sesar-</u> demonstrates-how-maximize-airport-capacity-helicopter-landing-procedure

A copy of the article is included in Appendix B of this report.

EGNOS Q4 2014 bulletin

A reference to the SNI approach to Barcelona airport performed in EXE-02.05-004 has been made in the EGNOS bulletin of the last quarter of 2014 (Q4 2014). The bulletin, prepared by the ESSP, includes information about the SNI approach to LEBL airport in the front cover and page 11.

The links to the bulletin are:

- http://view.pagetiger.com/Egnos-Bulletin/Q42014
- http://www.essp-sas.eu/download/egnos_bulletin/egnos_bulletin_13.pdf

A copy of the articles and the front cover is attached in Appendix C of this document.

SESAR Demonstration Activities internal workshop

Pildo Labs presented the project in SESAR Demonstration Activities internal workshop held in Lisbon (Portugal) 28 and 29 November 2013.

Maghreb Arab Press Online and Moroccan radios

The procedure performed in Teotuan airport (EXE-02.05-006) is being broadcasted by some Moroccan radios and has been published in the Maghreb Arab Press by ONDA.

A copy of the article is included in Appendix D of this report.

Results presentation in Helitech and Airmed conferences

The outcomes of some the flights performed in Poland (PinS departure, RNAV1 low level route and RNP APCH CAT H) and Barcelona (SNI approach) under the frame of NASCIO project have been presented in these international congresses.

Helitech is the largest exhibition in Europe dedicated to the helicopter sector. Airmed is an aeromedical services global congress that has been held for more than 30 years.

7 Next Steps

7.1 Project Outcomes

The following outcomes of the project activities have been identified:

- Outcome 1: successful flight demonstrations served to put into a pre-operational stage the implementation of the designed and validated procedures. The ultimate approval into operations by the National Aviation Authorities requires the development of local safety material by the ANSPs, which in most of the cases is already being put in place aside the actual project based on successful results obtained.
- **Outcome 2:** new SESAR navigation concepts have been operationally demonstrated, by involving pilots from operators and Air Traffic Controllers from ANSPs, at locations where important benefits will be obtained in comparison to existing solutions.
- Outcome 3: contribute with real in-flight tests and results to the development and validation of new design criteria for implementing SNI operations at busy airports, complementing other initiatives promoted under other European R&D Frameworks like Clean Sky.
- Outcome 4: improve time to market for concepts and services developed within SESAR and other European R&D Framework Programmes

7.2 Conclusions

The main conclusions of the flight demonstration exercises carried out in the frame of the project are:

- Conclusion 1: novel navigation operational concepts developed within SESAR, relying on Satellite Navigation technology and services, contributes to improve the fly ability of less served infrastructure, by providing best value for money solution to actual operators, in particular within general, business and regional aviation.
- **Conclusion 2:** rotorcraft community gets important safety and operational benefits throughout the introduction of Point-In-Space flight procedures and Low Level Routes, facilitating emergency operations today only possible under visual conditions and rules.
- **Conclusion 3:** Questionnaires to Pilots and ATCOs show an overall acceptance of the concepts implementation.

7.3 Recommendations

Based on the conclusions presented in previous chapter and the information acquainted during the project activities, the consortium would like to make the following recommendations:

- **Recommendation 1:** promote the definition of a standardized process for the ultimate approval by the different National Aviation Authorities of concepts demonstrated, by avoiding national flavours on interpreting and applying applicable regulations.
- **Recommendation 2:** extend the work performed on SNI concept, with further trials and demonstrations feeding in-flight results to the on-going initiatives.
- **Recommendation 3:** intensify the involvement of Operator Associations, like EHA or EBAA, on the promotion and training to operators on new concepts demonstrated.
- **Recommendation 4:** support the organization of a workshop on NASCIO results, involving Stakeholders and Operators Associations, as well as EASA for the Regulatory aspects.

8 References

8.1 Reference Documents

The documents mentioned in the template are examples that can be removed.

The following documents provide input/guidance/further information/other:

- [1] NASCIO Deliverable A1, version 00.01.01, date 21/12/2012
- [2] NASCIO Deliverables EXE-02.05-00X End Report, version 01.00.00, date 31/12/2014 (Replace X for the corresponding number of the demonstration exercise)



Appendix A NASCIO Press Releases

A.1 EXE-02.05-002





· ·

Successful EGNOS trial approaches at Sabadell and La Seu d'Urgell airports



Last September 2014, Pildo Labs and Aeroclub Barcelona-Sabadell performed a double EGNOS flight campaing at Sabadell and La Seu d'Urgell airports. The aim of this activity was to demonstrate the feasibility for the implementation and operation of EGNOS approaches in such a challenging areas where, nowadays, only VFR operations are permitted.

The demostration performed at Sabadell Airport, one of the most important airports for general aviation in Spain, was the first EGNOS approach ever designed and flown at that airport.

The use of EGNOS in that airport would allow flying in safer conditions and an increase in the capacity of the airport, whilst at the same time decreasing the noise produced by those approaches. This is an important topic taking into account that the airport is located only 20 km from Barcelona's city center. The second demonstration took place in the Airport of la Seu d'Urgell, with the support of Aeroports de Catalunya, the airport operator. This airport is located in the middle of Pyrenees, a very challenging scenario due to the mountainous landscape.

A curved approach (RNP AR) was designed and flown for the trial, again allowing flying in safer conditions whilst decreasing the number of disrupted and cancelled approaches caused by low visibility conditions.

founding members

Avenue de Cortenbergh 100 | B- 1000 Bruxelles | www.sesarju.eu

30 of 42

Pildo Labs has been coordinating both demonstrations, leading as well the procedure design and validation. The validation was performed by in-house developed platform called 'PLATERO'.

The activity, framed within the NASCIO project, funded by SESAR, is an important contribution to encourage the use of EGNOS operations into small VFR airports.





Avenue de Cortenbergh 100 | B- 1000 Bruxelles | www.sesarju.eu

A.2 EXE-02.05-003

PildoLabs



Pildo Labs and LPR accomplished first demonstration flights for helicopter RNAV low-level Route

Pildo's flight validation platform (PLATERO) as support in NASCIO Helicopters trials

On the second week of April, Pildo Labs and Polish Helicopter Emergency Medical Service operator (LPR) have performed the first demonstration flights planned within NASCIO Project. The demonstration was aimed to complete a route between the main base of LPR in Babice (Warsaw) and Łódź.

The first day of demonstration was dedicated to test Pildo's flight validation platform (PLATERO) in the Flight Training Simulator, property of LPR. PLATERO has been implemented as support tool for NASCIO flight trials. Regarding the real flights, 5 approaches and 5 departures were carried out at Babice airfield; a total of 6 approaches were performed at Łódź airport. The route between Babice and Łódź was also smoothly flown.

RNAV GNSS approaches and departures are showing better results than previous procedures implemented for flying and landing, by improving minimum altitude, and performance in not favorable weather conditions. During all procedures, PLATERO platform was computing the deviation respect to the desired path, and its external EFIS was providing to pilots, the accurate and necessary information to follow the expected trajectory.

As next step, NASCIO consortium will continue working on Rotorcraft scenarios. Partners are working in the launching of NASCIO demonstration flights for RNP-AR in Interlaken, Switzerland, to be carried out by REGA (Swiss HEMS operator) and Pildo Labs. The testing schedule would be announced opportunely.



Pildo Labs and LPR, as demonstration team from NASCID Consortium.

founding members

Avenue de Cortenbergh 100 | B- 1000 Bruxelles | www.sesarju.eu

32 of 42





Today's partners for Tomorrow's aviation

Successful tests at Barcelona Airport of simultaneous airplane-helicopter IFR operations



Pildo Labs and the helicopter operator CatHelicopters has recently performed flight trials in the terminal area of Barcelona airport, demonstrating the technical feasibility for the implementation of Simultaneous Non-Interfering (SNI) operations between fixed-wing aircraft and helicopters in busy airports.

The flight tests were performed in August, one of the busiest periods for Barcelona airport, without arranging any restrictions for the regular commercial operations. An average of 934 movements per day was handled by the airport during August.

The helicopter instrument flight procedure has been designed by Pildo Labs, while the approach air traffic controllers from ENAIRE (former AENA) have supported the trials too.

The activity, framed within the European SESAR project NASCIO, is an important contribution to the validation of the Simultaneous Non-Interfering (SNI) concept of operations.



33 of 42

A.4 EXE-02.05-005





Today's partners for Tomorrow's aviation

Successful LPV validation flights at Bratislava airport



Pildo Labs and the University of Zilina, with the support of LPS SR (ANSP of the Slovak Republic), have recently performed validation flights of RNP APCHs down to LPV minima in Bratislava airport.

The flight tests were performed the first week of October 2014 with a Piper Seneca III, property of University of Zilina. LPS SR was the responsible to design the fixed-wing instrument flight procedure and provided the Air Traffic Control service during the flights. Flight validation was performed by Pildo Labs using PLATERO in-house developed platform. The activity, framed within the European SESAR project NASCIO, is an important contribution to the validation of EGNOS operations in the Eastern European countries.

founding members

Avenue de Cortenbergh 100 | B- 1000 Bruxelles | www.sesarju.eu

34 of 42

A.5 EXE-02.05-006 & EXE-02.05-007





Today's partners for Tomorrow's aviation

PildoLabs, ONDA & DHMI perform the first EGNOS flights at Tetouan and Balikesir Airports





On December 2014, Pildo Labs, in cooperation with the national air navigation service providers (ONDA and DHMI) and local operators, performed the first EGNOS approaches (APV SBAS) at Tetouan and Balikesir airports. The Tetouan demonstration counted as well with the support of the commercial airline Royal Air Maroc Express.

In the Moroccan case, this is the second EGNOS approach flown and validated in the country, after the first one performed by Pildo and ONDA in Al-Hoceima in 2012, in the frame of SIRAJ project (http://siraj.ec.pildo.com).

This campaign arrives 2 days after the green light of European Parliament for the conclusion of a cooperation agreement between EU and Morocco for a worldwide system of satellite navigation (agreement that had been signed in 2006). In the Turkish case, EGNOS will be an important contributor to Balikesir airport, which only counts with an ILS (Instrument Landing System). After this successful campaign, DHMI plans to elaborate an implementation plan of EGNOS procedures from East to West of Turkey.

Those flights have been possible thanks to PLATERO, the flight validation platform developed in-house by Pildo Labs, which provides EGNOS horizontal and vertical guidance to the pilot.

These activities, framed within the European SESAR project NASCIO, are an important contribution to the use of EGNOS in the Eastern European region and North of Africa, edges of EGNOS coverage.



Avenue de Cortenbergh 100 | B- 1000 Bruxelles | www.sesarju.eu

35 of 42

A.6 EXE-02.05-008





Flight Validation Trials at Burgas Airport



In 2015 BULATSA intends to publish PBN procedures for Burgas airport (Bulgaria) validated within the NASCIO project.

The implementation of Performance Based Navigation (PBN) procedures for Burgas airport is on its final approach for landing.

In 2012 BULATSA commenced the work on the procedure design for implementation of new procedures based on satellite technology (GNSS) for the terminal area of Burgas airport – located in eastern Bulgaria.

Two years later, most of the developments were finalised and BULATSA took advantage of the SESAR NASCIO project for performing a Flight Validation campaign for the procedures. The flights were executed in November using the Bulgarian flight inspection aircraft and the support of Pildo Labs and its portable validation platform (PLATERO). The program will be completed with the publication of RNAV-1 departures and arrivals, and instrument approach procedures fully based on GNSS for serving both runway ends of the airport. Those procedures will be the first PBN manoeuvres published in Bulgaria and they will open the door for further implementation in other airports - Varna airport will be the next.



founding members

Avenue de Cortenbergh 100 | B- 1000 Bruxelles | www.sesarju.eu

36 of 42

Appendix B SESAR JU News Article



Home > Newsroom > News > SESAR demonstrates how to maximize airport capacity with helicopter landing procedure

SESAR DEMONSTRATES HOW TO MAXIMIZE AIRPORT CAPACITY WITH HELICOPTER LANDING PROCEDURE



06/10/2014



SESAR demonstration project, have shown the feasibility of introducing new satellite-based operations that allow helicopters to operate in airports without interfering with regular airport traffic. Once introduced, the demonstrated Simultaneous Non-Interfering (SNI) operations look set to maximize airport as well as airspace capacity and dramatically enhance the ability of helicopters to take passengers to and from city and business destinations.

Simultaneous non-interfering operations (SNI) are instrument flight procedures designed to enable helicopters to operate to and from airports without conflicting with fixed-wing traffic or requiring runway slots. These procedures employ satellite guidance technology to fly low-level corridors, often perpendicular to the direction of the duty runway, down to a given pointin-space in the close vicinity of the airport followed by a final visual landing.

These latest SNI trials are part of the Navigation SESAR Concepts Involving Operators (NASCIO) SESAR demonstration project, which is co-funded by the SESAR Joint Undertaking. The project aims to demonstrate new navigation specifications in eight different scenarios including rotorcraft and fixed wing aircrafts as the main users than get benefit of new navigation concepts.

The flight trials were performed by Pildo Labs and the helicopter operator CatHelicopters with the support of ENAIRE (formerly AENA) air traffic control. Taking place in August 2014, one of the busiest periods for Barcelona airport with close to 1,000 movements a day, the trials showed how the introduction of SNI is possible without constraining restrictions on regular commercial operations.




Thanks to NASCIO, busy airports now have the opportunity to open the door to the helicopter community,

founding members

Avenue de Cortenbergh 100 | B- 1000 Bruxelles | www.sesarju.eu

37 of 42

Appendix C EGNOS Q4 2014 Bulletin





European Global Navigation Satellite Systems Agency

Precise navigation, powered by Europe



founding members

Avenue de Cortenbergh 100 | B- 1000 Bruxelles | www.sesarju.eu

38 of 42

Successful tests of Simultaneous Airplane-Helicopter IFR operations

A series of flight trials conducted at Barcelona airport during August, one of its busiest periods with over 1,000 movements a day, showed the feasibility of introducing new EGNOS-based operations that allow helicopters to operate in airports without interfering with regular airport traffic.

The concept is known as **Simultaneous Non-Interfering (SNI)** operation and allows introducing rotorcraft instrument flight procedures at busy airports without interfering at all with the fixed-wing traffic or with the existing instrument flight procedures. Therefore, SNIs enable helicopters to operate to and from airports without requiring runway slots. These procedures employ satellite guidance technology to fly low-level corridors, often perpendicular to the direction of the duty runway, down to a given point-in-space in the close vicinity of the airport followed by a final visual landing.



The SNI flight procedure under test was a Point In Space (PinS) LPV enabled by EGNOS and designed by Pildo Labs. It was flown by the Barcelona-based operator CatHelicopters using Pildo Labs' GNSS Flight 'Validation Platform, while the approach air traffic controllers from ENAIRE (former AENA) supported the trials too. The flight demonstrations were run as part of NASCIO, a SESAR demonstration project.



Appendix D Maghreb Arab Press

| Press' | | s'Clippir | |
|---------|--|-----------|--|
| 6 | vendredi 26 décembre 2014 | | |
| Support | MAGHREB ARABE PRESSE ONLINE Media Internet Maroc : Quotidien en Universel +2 Langues (Edition n° 20141226) | 414 | |
| Titre | Test en vol d'une procédure de navigation aérienne par satellite à l'aéroport de Tétouan (ONDA) | 1/1 | |
| | rique "" en page / 1 au format publicitaire de "" représentant cm². stes : | | |

L'Office national des aéroports (ONDA) a participé, le 18 décembre courant, aux essais et démonstrations relatifs à un important projet de recherche et développement, portant sur les grandes possibilités qu'offrent les systèmes satellitaires à la navigation aérienne, aussi bien pour le trafic en route que pour les approches et les décollages, indique l'Office dans un communiqué parvenu jeudi à la MAP. Les démonstrations ont été opérées à l'aéroport de Tétouan et consistent en des tests en vol d'une procédure (approche avec guidage verticale) utilisant les signaux des satellites GPS et EGNOS au lieu et à la place des instruments classiques d'aide à l'atterrissage. L'équipe ONDA, constituée d'ingénieurs de l'aviation civile et de gestionnaires du trafic aérien, a eu la charge de mener l'étude et la conception de la procédure en question et de superviser les tests à l'aéroport de Tétouan, souligne-t-on de même source. Ces essais impliquent différents intervenants dans le domaine du management du trafic aérien, notamment les autorités de régulation, les fournisseurs de service de navigation et les opérateurs régionaux et commerciaux qui mettent tous leur savoir en commun et coopèrent de manière très étroite dans ce projet. Le projet de recherche et de développement appelé "NASCIO" est financé, conjointement, par la Commission européenne et Eurocontrol, précise l'ONDA.



Avenue de Cortenbergh 100 | B- 1000 Bruxelles | www.sesarju.eu

-END OF DOCUMENT-

founding members



Avenue de Cortenbergh 100 | B- 1000 Bruxelles | www.sesarju.eu

41 of 42